### MONO COUNTY TRI-VALLEY GROUNDWATER MANAGEMENT DISTRICT

P.O. BOX 936 BENTON, CA 93512 www.tvgmd.org

### **BOARD OF DIRECTORS**

Carol Ann Mitchell, chairperson
Phil West, Vice-Chairperson
Marion Dunn, Secretary
Richard Moss
Dr. Dave Doonan
Geri Bassett
Matt Doonan

Rhonda Duggan, Mono County District 2 Supervisor (Ex-Officio Member)

REGULAR MEETING AGENDA

January 27, 2021 at 6:30 p.m.

TELE/VIDEO CONFERENCE ONLY – NO PHYSICAL LOCATION

#### Important Notices to the Public Regarding COVID-19

In observance of recommendations by the Centers for Disease Control and Prevention (CDCP), the California Department of Public Health (CDCP), and local Public Health Officials related to minimizing the spread of COVID-19. Please note that this meeting will be conducted remotely via tele-video conferencing services. As authorized by Governor Newsom's Executive Order, N-29-20, dated March 17, 2020, members of the Board may attend and participate in this meeting from separate remote locations.

### To Join by Computer Video or Audio:

Join Zoom Meeting

https://us02web.zoom.us/j/81567793656?pwd=a1h0aUJacGZKQkpKRWc0QUN6OGFLQT09

Meeting ID: 815 6779 3656

Passcode: 663274

#### One tap mobile

+16699009128,,81567793656#,,,,\*663274# US (San Jose)

+12532158782,,81567793656#,,,,\*663274# US (Tacoma)

#### Dial by your location

+1 669 900 9128 US (San Jose)

+1 253 215 8782 US (Tacoma)

+1 346 248 7799 US (Houston)

+1 301 715 8592 US (Washington D.C)

+1 312 626 6799 US (Chicago)

+1 646 558 8656 US (New York)

Meeting ID: 815 6779 3656

Passcode: 663274

Find your local number: https://us02web.zoom.us/u/kzJE1iEsY

#### **AGENDA**

#### Roll Call

- 1. Public Comment
- 2. Correspondence (if any)
  - a. January 5, 2021 Public Records Act Request from Alisa Ellsworth, Senior Environmental Scientist, California Department of Fish and Wildlife [Exhibit A]
- 3. Welcome New Mono County Supervisor for District 2, Rhonda Duggan
- 4. Brief Report of Director Activities
- 5. Continued Discussion of Revising District Advisory Board
- 6. Discussion of January 14, 2021 Owens Valley Groundwater Authority (OVGA) Meeting
- 7. District Regaining Groundwater Sustainability Agency Status
  - a. Discuss publication and posting of Notice of Hearing for groundwater sustainability decision (newspapers, dates, durations, physical locations)
  - Discuss process and next steps public hearing; adoption of resolution; send statutorily required materials to Department of Water Resources (DWR); discuss with DWR and negotiation with OVGA; request Mono County withdraw from OVGA
- 8. PUBLIC HEARING District Decision to be Groundwater Sustainability Agency [Water Code § 10723]
  - a. Board Discussion
  - b. Discussion of Interested Parties, Water Users, and Other Local Agencies Regulating Groundwater and How District Will Engage With Them
  - c. Public Comment
  - d. Possible Adoption of "Resolution of the Board of Directors of the Mono County Tri-Valley Groundwater Management District Deciding to Become the Groundwater Sustainability Agency for All Portions of the Owens Valley Groundwater Basin Within the Statutory Boundaries of the District" [Exhibit B]
- 9. Schedule February 2021 meeting
- 10. Public Comment

#### Adjournment

From: Ellsworth, Alisa@Wildlife

To: <u>Jason Canger</u>

Subject: Tri Valley Groundwater Management District PRA

**Date:** Tuesday, January 5, 2021 5:43:10 PM

Attachments: TVGM Hammil.pdf

TVGM Chalfant.pdf

Chalfant Hammil DWRWells.xlsx

**CAUTION:** This email originated from outside of the organization. Do not click links or open attachments unless you recognize the sender and know the content is safe.

Jason,

This is a request under the California Public Records Act. I, Alisa Ellsworth, as a representative of the California Department of Fish and Wildlife (CDFW), would like to formally request all available well data for the Tri Valley Groundwater Management District service area within Hammil and Chalfant Valleys from Marble Creek at Highway 6 in the north and Highway 6 at the Mono County line in the south. The two attached maps (TVGM\_Hammil.pdf and TVGM\_Chalfant.pdf) and table (Chalfant\_Hammil\_DWRWells.xlsx) shows locations publicly available from the California Department of Water Resources Well Completion Report database and CDFW is seeking additional information on these or any additional wells within the area described in this email and on the attached maps that includes the following:

- 1) well construction information,
- 2) ground water level monitoring data,
- 3) pump test data, and
- 4) specific well locations -addresses/coordinates (the DWR location information is poor)

CDFW understands that there may be costs associated with preparing this information and requests to have the invoice be prepared for: California Department of Fish and Wildlife

Attn: Alisa Ellsworth

787 N. Main Street, Suite 220

Bishop, CA 93514

Alisa.ellsworth@wildlife.ca.gov

Feel free to contact me via email or my phone number below with any questions.

Senior Environmental Scientist

Alisa Ellsworth

Lands North Program

787 North Main Street Suite 220

Bishop, Ca 93514

(760) 937-2519

Alisa. Ellsworth@wildlife.ca.gov

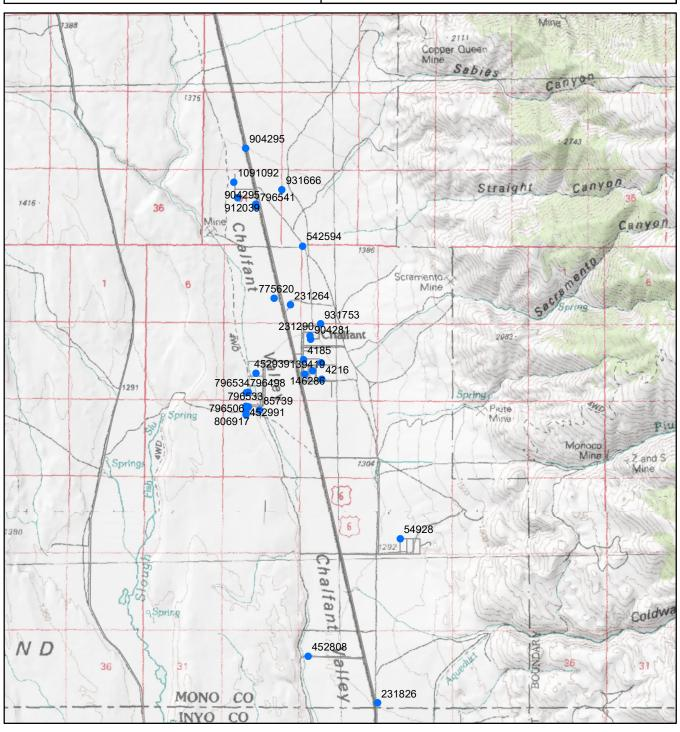
Well_ID	Y_Cord	X_Cord	Well_Dept	Water_Level	Yield_GPM Year	L	Location
231826	37.46375	-118.349	610	125	675	1985 (	Chalfant
452808	37.47262	-118.366	256	35	400	1996 (	Chalfant
54928	37.49476	-118.344	250	55	0	1980 (	Chalfant
452991	37.51814	-118.381	195	65	75	2000 (	Chalfant
806917	37.51873	-118.381	220	64	100		Chalfant
85739	37.51902		220	60	0		Chalfant
796506	37.51961		180	48	25		Chalfant
796533	37.5198		215	62	0		Chalfant
796498	37.52235		210	52	40		Chalfant
796534	37.52239	-118.38	220	57	40		Chalfant
4216	37.52481		335	41	125		Chalfant
139419	37.52583		80	25	0		Chalfant
452939	37.52599		155	48	35		Chalfant
146286	37.52641		100	22	0		Chalfant
931741	37.52793	-118.363	212	46	150		Chalfant
4185	37.52853		210	54	70		Chalfant
904281	37.5324		200	47	55		Chalfant
231290	37.533		115	35	60		Chalfant
931753	37.53526		215	54	180		Chalfant
231264	37.53883	-118.37	105	42	80		Chalfant Chalfant
775620 542594	37.5401 37.54996		160 400	0 70	0 100		Chalfant
796541	37.55733		153	110	0		Chalfant
904295	37.55784	-118.378	195	62	0		Chalfant
912039	37.55905	-118.378	235	118	50		Chalfant
931666	37.56053		415	130	200		Chalfant
1091092	37.56194		200	130	35		Chalfant
904295	37.56839		200	20	0		Chalfant
579218	37.61513		495	0	0		Hammil
		-118.394	300	140	50		Hammil
9157	37.62904		660	162	1500		Hammil
315124	37.62967		480	0	0		Hammil
1076829	37.63571		500	140	1400	2004 F	Hammil
4713	37.63668	-118.401	580	146	1600	2019 F	Hammil
315125	37.64424	-118.399	720	0	0	1990 F	Hammil
36614	37.64443	-118.393	633	0	0	1970 H	Hammil
492645	37.6482	-118.404	560	136	38	1993 H	Hammil
1091064	37.65061	-118.398	355	109	50	2006 H	Hammil
775628	37.65184	-118.396	310	52	60	2002 F	Hammil
425681	37.66	-118.4	615	104	2500	2000 F	Hammil
3619	37.66086	-118.401	800	149	2000	2019 F	Hammil
396165	37.66156	-118.397	300	111	175	1994 H	Hammil
491342	37.66179	-118.41	642	120	3000	1992 F	Hammil
221155	37.66205	-118.398	698	166	2200	2014 H	Hammil
256603	37.66633	-118.416	178	100	70	1986 F	Hammil
221155	37.66697	-118.406	698	166	2200	2014 H	Hammil


396201	37.66702	-118.418	360	123	150	1994 Hammil
434208	37.66709	-118.417	0	0	0	1995 Hammil
396381	37.66798	-118.403	260	114	100	1993 Hammil
904285	37.66837	-118.417	310	105	0	2006 Hammil
1091095	37.66911	-118.408	260	112	15	2007 Hammil
1091065	37.6692	-118.413	355	47	0	2006 Hammil
434205	37.66926	-118.415	350	113	500	1995 Hammil
8013	37.6694	-118.411	395	175	100	2020 Hammil
700784	37.6694	-118.407	400	117	100	1999 Hammil
422745	37.66942	-118.417	400	126	1000	1997 Hammil
396382	37.66947	-118.407	260	130	100	1993 Hammil
904285	37.67181	-118.416	315	110	0	2006 Hammil
8437	37.67329	-118.399	300	137	0	1955 Hammil
8438	37.67329	-118.399	307	0	0	1955 Hammil
8438	37.67329	-118.399	307	0	0	0 Hammil
700778	37.67446	-118.412	300	117	100	1999 Hammil
700777	37.67468	-118.412	420	117	200	1999 Hammil
231839	37.67478	-118.409	215	100	0	1983 Hammil
139403	37.67484	-118.417	200	70	0	1978 Hammil
146267	37.67542	-118.416	150	84	0	1978 Hammil
317449	37.67547	-118.41	320	100	200	1990 Hammil
770233	37.67554	-118.411	350	125	150	2000 Hammil
912032	37.67556	-118.413	425	130	150	2005 Hammil
770246	37.67609	-118.416	340	125	150	2000 Hammil
796536	37.67652	-118.405	300	123	40	2003 Hammil
26789	37.67689	-118.416	710	165	1250	2015 Hammil
796531	37.67724	-118.407	315	140	50	2003 Hammil
700776	37.67976	-118.411	360	117	50	1999 Hammil
350073	37.67997	-118.408	240	115	80	1992 Hammil
904257	37.68003	-118.405	335	0	90	2005 Hammil
503238	37.68006	-118.413	597	40	0	1999 Hammil
770244	37.68007	-118.407	365	127	200	2001 Hammil
396379	37.6847	-118.409	260	121	35	1993 Hammil
775622	37.68634	-118.408	358	143	0	2002 Hammil
64525	37.68788	-118.399	500	0	0	1970 Hammil
106110	37.6879	-118.417	506	0	0	1976 Hammil
231287	37.68832	-118.399	250	130	0	1982 Hammil
904257	37.68858	-118.399	335	20	90	2005 Hammil
770238	37.69033	-118.412	300	145	200	2000 Hammil
317469	37.69319	-118.401	335	166	65	1990 Hammil
60694	37.69342	-118.406	440	135	500	1981 Hammil
422743	37.69426	-118.405	640	110	2800	1997 Hammil
60693	37.6948	-118.406	280	135	300	1980 Hammil
496977	37.69488	-118.407	390	163	1500	1995 Hammil
317490	37.6957	-118.418	330	140	65	1991 Hammil
542595	37.69921	-118.42	450	150	1000	1995 Hammil
396043	37.70544	-118.412	250	189	0	1995 Hammil

806916	37.7068	-118.415	410	196	150	2003 Hammil
701063	37.70814	-118.408	346	238	30	1998 Hammil
231291	37.71291	-118.43	305	145	60	1982 Hammil
1207	37.74386	-118.452	200	10	0	1998 Hammil

### Mono County/ Tri-Valley Groundwater Management District Data Request

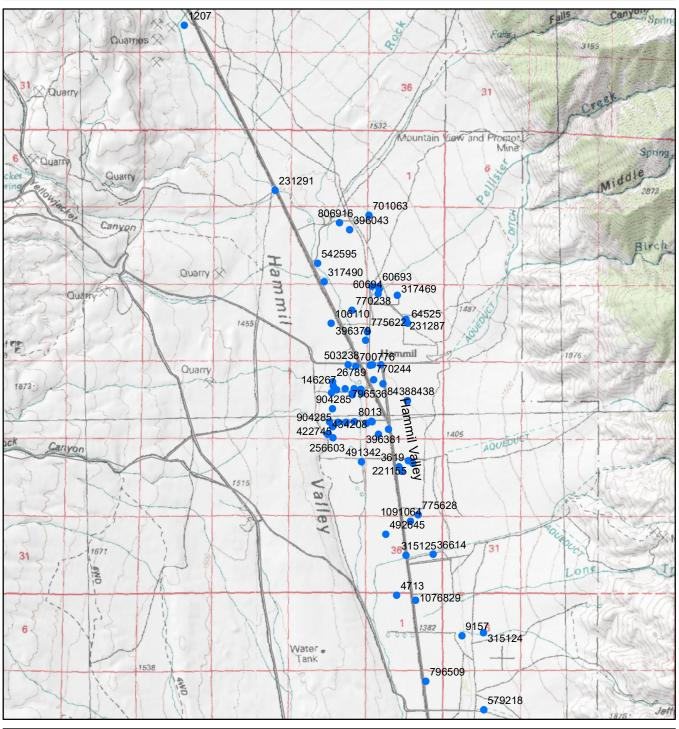
Map 1. Chalfant Valley






### Mono County/ Tri-Valley Groundwater Management District Data Request

Map 2. Hammil Valley





### **EXHIBIT B**

R21-1 A RESOLUTION OF THE BOARD OF DIRECTORS 2 OF THE MONO COUNTY TRI-VALLEY GROUNDWATER MANAGEMENT DISTRICT DECIDING TO BECOME THE GROUNDWATER 3 SUSTAINABILITY AGENCY FOR ALL PORTIONS OF THE **OWENS VALLEY GROUNDWATER BASIN** 4 WITHIN THE STATUTORY BOUNDARIES OF THE DISTRICT 5 WHEREAS, the Mono County Tri-Valley Groundwater Management District (the 6 "District") is a special district created by legislation approved by the State of California and charged with managing groundwater resources within the Benton, Hammil, and Chalfant 7 Valleys of Mono County (see California Water Code Appendix Chapter 128); and 8 **WHEREAS**, the TVGMD's jurisdiction overlies a portion of the groundwater basin 9 delineated in Department of Water Resources' (DWR) Bulletin 118 as the Owens Valley Groundwater Basin (the "Basin") and designated as a low-priority basin by ("DWR"); and 10 WHEREAS, the Sustainable Groundwater Management Act of 2014 ("SGMA") was 11 enacted by the California Legislature through Senate Bills 1168 and 1319 and Assembly Bill 1739 and took effect on January 1, 2015; and **12** 13 WHEREAS, SGMA provides for the management of groundwater basins designated by DWR as high-priority and medium-priority basins by the State Water Resources Control 14 Board ("State Water Board") in the event that no local agency decides to serve as the Groundwater Sustainability Agency ("GSA") for such a basin by June 30, 2017 and a 15 Groundwater Sustainability Plan ("GSP") is not adopted by the GSA for such a basin by January 30, 2022 (for high-priority and medium-priority basins); and 16 **17** WHEREAS, subdivision (a) of Water Code section 10723 authorizes any local agency or combination of local agencies overlying a groundwater basin to elect to become a GSA for 18 that basin under SGMA: and 19 WHEREAS, subdivision (c)(1)(H) of section 10723 provides that the District is the exclusive local agency within its statutory boundaries and, therefore, shall serve as the GSA 20 within its boundaries, unless it notifies the California Department of Water Resources 21 ("DWR") otherwise; and 22 WHEREAS, after noticing public hearings to receive input on its election to serve as the GSA for the portion of the Basin within its jurisdiction and holding and/or participating in 23 such meetings throughout the region at which the requirements of SGMA, and the potential for the TVGMD to serve as the GSA within its boundaries, were discussed and public and 24 stakeholder input was provided, on March 15, 2017, the Board of Directors of the District **25** elected to become the GSA within the portion of the Basin within its jurisdiction and affirmed its commitment to work collaboratively with other local agencies within the Basin to 26

**28** 

27

sustainably manage groundwater resources in a manner that preserves local control and

minimizes adverse impacts to local groundwater users;

## **EXHIBIT B**

1	<b>WHEREAS</b> , based on the Basin's then-designation by DWR as a medium-priority basin; the concern that the State Water Board might determine the Basin to be "probationary"		
3	and impose its management and regulation on groundwater use within the Basin; and the belief that DWR would be more likely to award a GSP preparation grant to a single GSA than		
4	multiple GSA, (i) on or about August 1, 2017, the District decided to join the Owens Valley Groundwater Authority (OVGA) Joint Powers Agreement to create a single GSA for the Basin		
5	and (ii) thereafter, on April 18, 2018, the District withdrew its "exclusive" GSA status and directed staff to notify DWR of its withdraw that status; and		
6	WHEREAS, in June or July 2018, DWR recognized the OVGA as the exclusive GSA		
7	for the Basin; and		
8	WHEREAS, in October 2017, the OVGA applied for a GSP preparation grant and in September 2018 was awarded a grant for approximately \$725,000.00 for the preparation of		
9	GSP for the Basin; and		
10	WHEREAS, in February 2019, DWR re-designated the Basin a low-priority basin		
11	thereby eliminating the SGMA requirement that a single GSA (or multiple GSAs) be formed for the preparation of a GSP (or coordinated GSPs) for the sustainable management of		
12	groundwater within the Basin; and		
13	WHEREAS, between March 2019 and August 2019, more than half of the original		
14	local public agency members of the OVGA, including the District, requested and were granted permission to withdraw from the OVGA joint powers agreement following DWR's re-		
15	designation of the Basin as a low-priority basin; and		
16	WHEREAS, several local public agency members, including the County of Mono, and		
17	other entities and organization since added to the OVGA board of directors as "interested parties" have remained members of the OVGA and continue to prepare a GSP for the Basin;		
18	and		
19	<b>WHEREAS</b> , the District does not feel it necessary to prepare and/or implement a GSP while the Basin is designated a low-priority and is concerned about regulation of groundwater		
20	in that portion of the Basin within the District's jurisdiction by an agency controlled primarily		
21	by non-Mono County and non-District members and interests; and		
22	WHEREAS, on September 23, 2020; October 7, 2020; October 28, 2020; November 18, 2020; and December 16, 2020, the District noticed public hearings where it discussed		
23	and received public comment/input on the option of it deciding to act and serve as the GSA for that portion of the Basin within the District's statutory boundaries; and		
24	WHEREAS, having considered all comments and input received, the District Board of		
25	Directors wishes to formalize its decision to become the GSA for that portion of the Basin within its statutory boundaries and also affirm its commitment to work collaboratively with		
26	other local agencies within the Basin to sustainably manage groundwater resources in a		

manner that preserves local control and minimizes adverse impacts to local groundwater

27

28

users.

# **EXHIBIT B**

1 2 3	NOW, THEREFORE, BE IT RESOLVED by the Board of Directors of the Mono County Tri-Valley Groundwater Management District that, in accordance with California Water Code section 10723(c)(1)(H), the Mono County Tri-Valley Groundwater Management District hereby declares its decision to serve as the GSA for those portions of the Owens Valley					
4	Groundwater Basin which are within its statutory boundaries.					
5	<b>BE IT FURTHER RESOLVED</b> that within thirty days of adoption of this resolution, staf is directed to file with the Department of Water Resources such documentation (including a					
6	notice of the District's decision to serve as the GSA pursuant to Water Code section10723(d) the information set forth in section 10723.8, and a copy of this resolution) as is necessary to					
7	inform the Department of Water Resources of the District's decision.					
8	BE IT FURTHER RESOLVED that the District remains committed to working with its partner local agencies and other local agencies to achieve sustainable groundwater					
9	management for the Basin in a manner that preserves local control and minimizes adver					
10	impacts to current groundwater users.					
11	PASSED, APPROVED and ADOPTED this 27th day of January, 2021, by the following vote, to wit:					
12	AYES:					
13	NOES:					
14 15	ABSENT: ABSTAIN:					
16						
17	Carol Ann Mitchell, Chair Mono County Tri-Valley Groundwater					
18	Management District					
19						
20						
21						
22						
23						
24						
25						
26						
27						
28						