Mono County Community Development Department

PO Box 347 Mammoth Lakes, CA 93546 760.924.1800, fax 924.1801 commdev@mono.ca.gov

Planning Division

PO Box 8 Bridgeport, CA 93517 760.932.5420, fax 932.5431 www.monocountv.ca.gov

DIRECTOR REVIEW APPLICATION

DIRECTOR REVIEW APPLICATION	APPLICATION # FEE \$ DATE RECEIVED RECEIVED BY RECEIPT # CHECK # (NO CASH)		
APPLICANT/AGENT			
ADDRESS	CITY/STATE/ZIP		
TELEPHONE ()	E-MAIL		
OWNER , if other than applicant			
ADDRESS	CITY/STATE/ZIP		
TELEPHONE ()	E-MAIL		
DESCRIPTION OF PROPERTY:			
Assessor's Parcel # Gen	eral Plan Land Use Designation		
	scribe the proposed project in detail, using additional e or inadequate project description may delay project		
I CERTIFY UNDER PENALTY OF PERJUF	RY THAT I am: legal owner(s) of the subject property		

Signature Signature Date

Mono County Community Development Department

P.O. Box 347 Mammoth Lakes, CA 93546 (760) 924-1800, fax 924-1801 commdev@mono.ca.gov

Planning Division

P.O. Box 8 Bridgeport, CA 93517 (760) 932-5420, fax 932-5431 www.monocounty.ca.gov

PROJECT INFORMATION

(To be completed by applicant or representative)

NOTE: Please answer all questions as accurately and completely as possible to avoid potential delays in processing. Attach additional sheets if necessary.

I.	TYPE OF PROJECT (check any permit(s) requested):
	☐ Director Review ☐ Use Permit ☐ Lot Line Adjustment ☐ Land Division (4 or fewer) ☐ Subdivision ☐ Specific Plan ☐ Variance ☐ General Plan Amendment ☐ Other
	APPLICANT
	PROJECT TITLE
	LOT SIZE (sq. ft./acre) ASSESSOR'S PARCEL #
	PROJECT LOCATION
	Has your project been described in detail in the project application? Yes \Box No \Box
	Please Specify: Number of Units Building Height/# of floors Number of Buildings Density (units/acre) Total lot coverage/impervious surface (sq. ft. & %) a. Buildings (first-floor lot coverage / sq. ft. & %) b. Paved parking & access (sq. ft. & %) Landscaping/screening and fencing: a. Landscaping (sq. ft. & %) b. Undisturbed (sq. ft. & %)
	Total parking spaces provided: a. Uncovered b. Covered c. Guest/Handicapped
II.	SITE PLAN Are all existing and proposed improvements shown on the Plot Plan (see attached Plot Plan Requirements)? Yes □ No □
III.	<u>ENVIRONMENTAL SETTING</u> Use one copy of the Tentative Map or Plot Plan as needed to show any necessary information. Attach photographs of the site, if available.

1.	VICINITY MAP: Attach a copy of assessor's parcel pages or a vicinity map showing the subject property in relation to nearby streets and lots or other significant features.		
2.	EXISTING DEVELOPMENT: Vacant If the site is developed, describe all existing uses/improvements such as		
	structures, roads, etc. Does the Plot Plan show these uses? Yes \(\sigma\) No \(\sigma\)		
3.	ACCESS/CIRCULATION: Name of Street Frontage(s) Paved Dirt No existing access		
	Are there any private roads, drives or road easements on/through the property? Yes No No		
	Has an encroachment permit been submitted to Public Works or Caltrans? Yes \(\sigma\) No \(\sigma\)		
	Does the property have any existing driveways or access points? Yes \(\begin{array}{c}\D\\\\\\\\\\\\\\\\\\\\\\\\\\\\\\\\\\		
	Are any new access points proposed? Yes \(\bigcup \) No \(\bigcup \) Does the Plot Plan show the driveways or access points? Yes \(\bigcup \) No \(\bigcup \)		
	Describe the number and type of vehicles associated with the project		
4.	ADJACENT LAND USES: A. Describe the existing land use(s) on adjacent properties. Also note any major man-made or natural features (i.e., highways, stream channels, number and type of structures, etc.). LAND USE LAND USE		
	North South		
	East West		
	B. Will the proposed project result in substantial changes in pattern, scale or character of use in the general area? Yes \(\sigma\) No \(\sigma\) If YES, how does the project propose to lessen potential adverse impacts to surrounding uses?		
5	SITE TOPOGRAPHY:		
0.	Is the site on filled land? Yes \(\begin{array}{c}\) No \(\begin{array}{c}\) Describe the site's topography (i.e., landforms, slopes, etc.)		
_			
6.	DRAINAGES: A. Describe existing drainage ways or wetlands on or near the project site (i.e., rivers, creeks and drainage ditches 12" or deeper and/or within 30' of the property)		
	B. Are there any drainage easements on the parcel? Yes \square No \square		
	C. Will the project require altering any streams or drainage channels? Yes \(\sigma\) No \(\sigma\) If YES, contact the Department of Fish and Game for a stream alteration permit. IF YES TO ANY OF THE ABOVE, show location on plot plan and note any alteration or work to be done within 30 feet of the stream or drainage.		
7.	VEGETATION: A. Describe the site's vegetation and the percentage of the site it covers (map major areas of vegetation on the Plot Plan)		
	B. How many trees will need to be removed?		

	D.	Has the site been used for the production of agricultural crops/trees or grazing/pasture land in the past or at the present time? Yes \(\begin{array}{c}\) No \(\beta\) Is landscaping/planting of new vegetation proposed? Yes \(\beta\) No \(\beta\)
8.		LDLIFE: Will the project impact existing fish and wildlife? Yes \(\begin{align*}\sum \text{No } \begin{align*}\sum \text{Describe existing fish and wildlife on site and note any proposed measures (if any) to avoid or mitigate impacts to fish and wildlife \(\begin{align*}\sum \text{No } \begin{align*}\sum
	В.	Are there any unique, rare or endangered animal species on site? Yes \square No \square
9.		ULTURAL RESOURCES: Are there any cemeteries, structures or other items of historical or archaeological interest on the property? Yes No Specify
10.	A. B. C.	Will more than 10,000 square feet of site area be cleared and/or graded? Yes \(\subseteq \) No \(\subseteq \) If YES, how much? Will the project require any cuts greater than 4' or fills greater than 3'? Yes \(\subseteq \) No \(\subseteq \) Will the project require more than 200 cubic yards of cut or fill? Yes \(\supseteq \) No \(\supseteq \) If YES, how much? \(\supseteq \) If YES to A, B or C, contact the Department of Public Works for a grading permit. Will site grading of 10% or more occur on slopes? Yes \(\supseteq \) No \(\supseteq \) Note any measures to be taken to reduce dust, prevent soil erosion, or the discharge of earthen material off site or into surface waters
11.	А. В.	R QUALITY: Will the project have wood-burning devices? Yes \(\bigcup \) No \(\bigcup \) If YES, how many? \(\bigcup \) What fuel sources will the proposed project use? Wood \(\bigcup \) Electric \(\bigcup \) Propane/Gas \(\bigcup \) Will the proposal cause dust, ash, smoke, fumes or odors in the vicinity? Yes \(\bigcup \) No \(\bigcup \)
12.		SUAL/AESTHETICS: How does the proposed project blend with the existing surrounding land uses?
	В.	How does the proposed project affect views from existing residential/commercial developments, public lands or roads?
	C.	If outdoor lighting is proposed, describe the number, type and location
13.	А.	TURAL HAZARDS: Is the site known to be subject to geologic hazards such as earthquakes, landslides, mudslides, ground failure, flooding, avalanche or similar hazards? Yes \(\sigma\) No \(\sigma\) (Circle applicable hazard[s]). Will any hazardous waste materials such as toxic substances, flammables or explosives be used or generated? Yes \(\sigma\) No \(\sigma\) Does the project require the disposal or release of hazardous substances? Yes \(\sigma\) No \(\sigma\)
	D.	Will the project generate significant amounts of solid waste or litter? Yes \square No \square

	E.	Will there be a substantial change in existing noise or vibration levels? Yes If YES to any of the above, please describe	No U
		If YES to any of the above, please describe	Tore on back
14.		OTHER PERMITS REQUIRED: List any other related permits and other public approvals required for this including those required by county, regional, state and federal agencies: ☐ Encroachment Permits from Public Works or Caltrans. ☐ Stream Alteration Permit from Department of Fish and Game ☐ 404 Wetland Permit from Army Corps of Engineers ☐ Grading Permit from Public Works	project,
		☐ Building Permit from County Building Division	
		☐ Well/Septic from County Health Department	
		☐ Timber Land Conversion from California Department of Forestry	
		☐ Waste Discharge Permit from Lahontan Regional Water Quality Control E☐ Other	Board
IV.		SERVICES	
	1.	of service. Electricity	
		Underground Overhead (Show location of existing utility lines on Ple	ot Plan)
		Road/Access	
		Water Supply	
		Sewage Disposal	
		Fire Protection	
		School District	
	2.	If an extension of any of the above is necessary, indicate which service(s), extension(s), and the infrastructure proposed	
info info tha	orm orm it th	PIFICATION : I hereby certify that I have furnished in the attached exhibits nation required for this initial evaluation to the best of my ability, a nation presented is true and correct to the best of my knowledge and belief. This information, together with additional information that I may need to proby Mono County to prepare a Specific Plan in compliance with state law.	and that the I understand
Sig	nat	ture Date	
For			

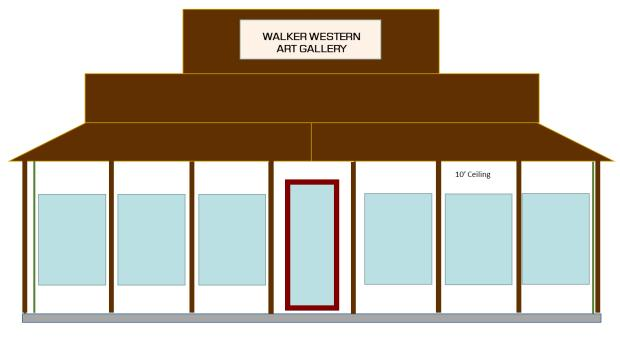
NOTE: Failure to provide any of the requested information will result in an incomplete application and thereby delay processing.

	E.	Will there be a substantial change in existing noise or vibration levels? Yes U No U If YES to any of the above, please describe
		More on back
14.		OTHER PERMITS REQUIRED: List any other related permits and other public approvals required for this project, including those required by county, regional, state and federal agencies: List any other related permits and other public approvals required for this project, including those required by county, regional, state and federal agencies: List any other related permits and other public approvals required for this project, including permit from Public Works or Caltrans. List any other related permits from Public Works or Caltrans. List any other public works or Caltrans. List any other public works or Caltrans. List and Federal agencies: List any other public from Public Works or Caltrans. List and federal agencies: List any other public form Public Works or Caltrans. List and federal agencies: List any other public form Public Works or Caltrans. List and federal agencies: List any other public form Public Works or Caltrans. List and federal agencies: List any other public for this project, including Division and Game List and Federal agencies: List any other public form Public Works or Caltrans. List and federal agencies: List any other public form Public Works or Caltrans. List and federal agencies: List and federal ag
IV.		<u>SERVICES</u>
	1.	Indicate how the following services will be provided for your project and the availability of service. Electricity Liberty Power Underground Overhead (Show location of existing utility lines on Plot Plan)
		Road/Access Highway 395, Walker CA
		Water Supply well
		Sewage Disposal septic
		Fire Protection
		School District Coleville
	2.	If an extension of any of the above is necessary, indicate which service(s), the length of extension(s), and the infrastructure proposed
		Electric is existing overhead from accross HWY395. Underground from pole to building corner.
info info that used	rm rm th d b	AFICATION: I hereby certify that I have furnished in the attached exhibits the data and ation required for this initial evaluation to the best of my ability, and that the ation presented is true and correct to the best of my knowledge and belief. I understand his information, together with additional information that I may need to provide, will be by Mono County to prepare a Specific Plan in compliance with state law. Date

NOTE: Failure to provide any of the requested information will result in an incomplete application and thereby delay processing.




Front View



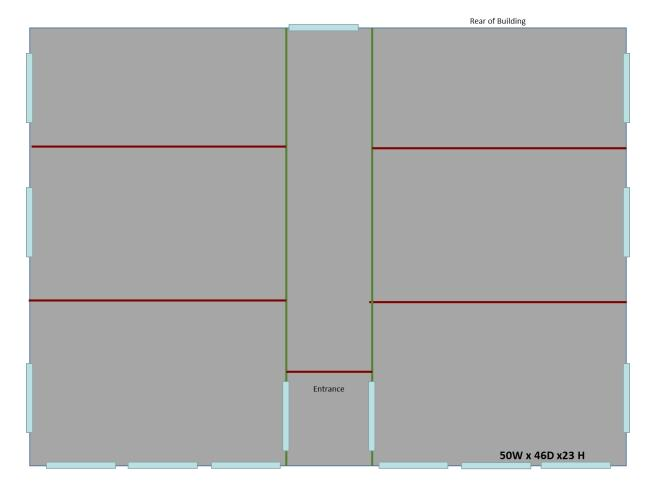
50W x 46D x23 H

Side View

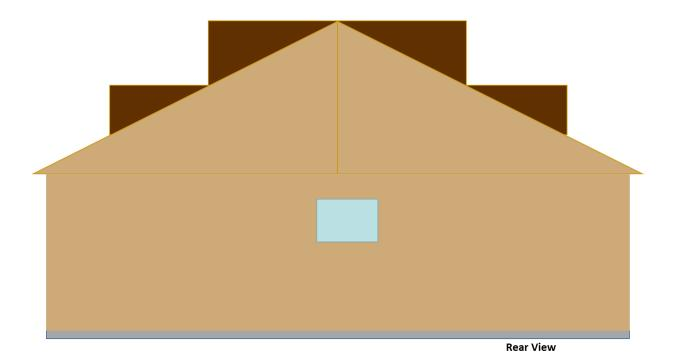


50W x 46D x23 H

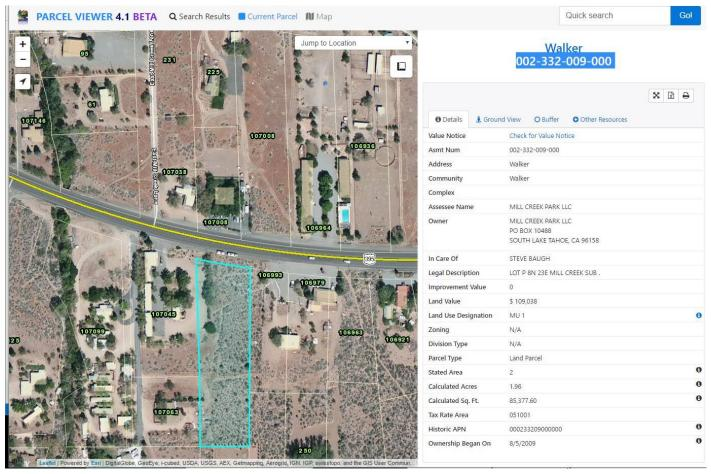
Floor Plan

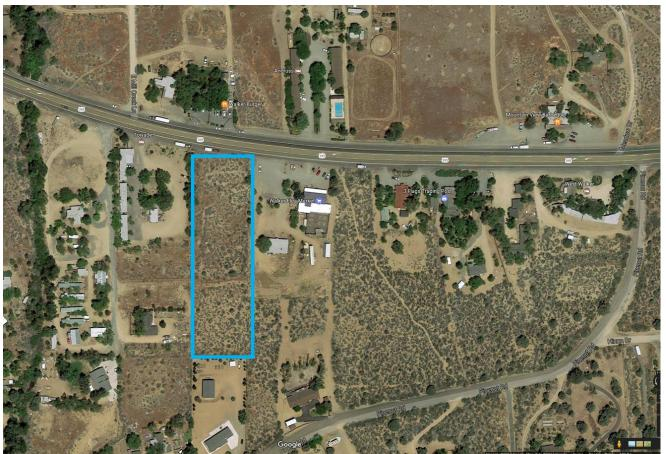


Rear View



Parcel Map





Street View of Vacant Lot



Walker Burger across the Street

